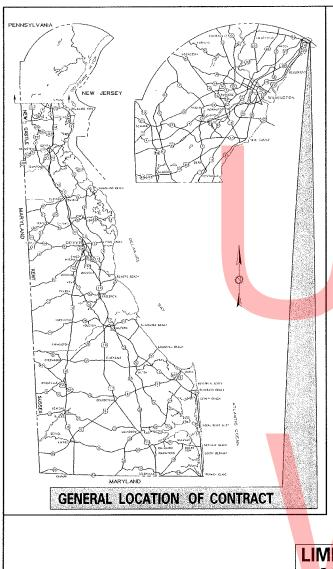


Jefficial T201506101

Location #1 Ridge Road Striping and Signing Plans



THE STATE OF DELAWARE **DEPARTMENT OF TRANSPORTATION**



PROPOSED SIGNING AND STRIPING PLANS FOR:

PAVEMENT AND REHABILITATION NORTH-I, 2015 LOCATION 1, RIDGE ROAD

CONTRACT NUMBER: T201506101 FEDERAL AID PROJECT NUMBER: ESTP-2015(15)

TRI-STATE MALL

M.R. #: N17A LIMIT OF CONSTRUCTION COUNTY: NEW CASTLE **CONTRACT T201506101 PENNSYLVANIA** STATE LINE 95

LIMIT OF CONSTRUCTION **CONTRACT T201506101** ROAD 17 (SR 92, NAAMANS ROAD)

MANANS 2 MAAMANS 495 ALCOT **PROJECT LOCATION 1**

NOT TO SCALE

04/13/2015

RECOMMENDED

PREPARED BY THE CONSULTING FIRM OF

1352 Marrows Road

Newark, DE 19711 TELEPHONE: (302) 731-9176 Fax: (302) 731-7807

RECOMMENDED

RECOMMENDED RECOMMENDED

RECOMMENDED

U.S. CUSTOMARY SHEET NO

UNITS

FINAL PLANS

APPROVED

APPROVED DESIGN EXCEPTIONS

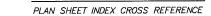
ADDENDA & REVISIONS

INDEX OF SHEETS

PLAN SHEET INDEX

NOTES AND DETAILS

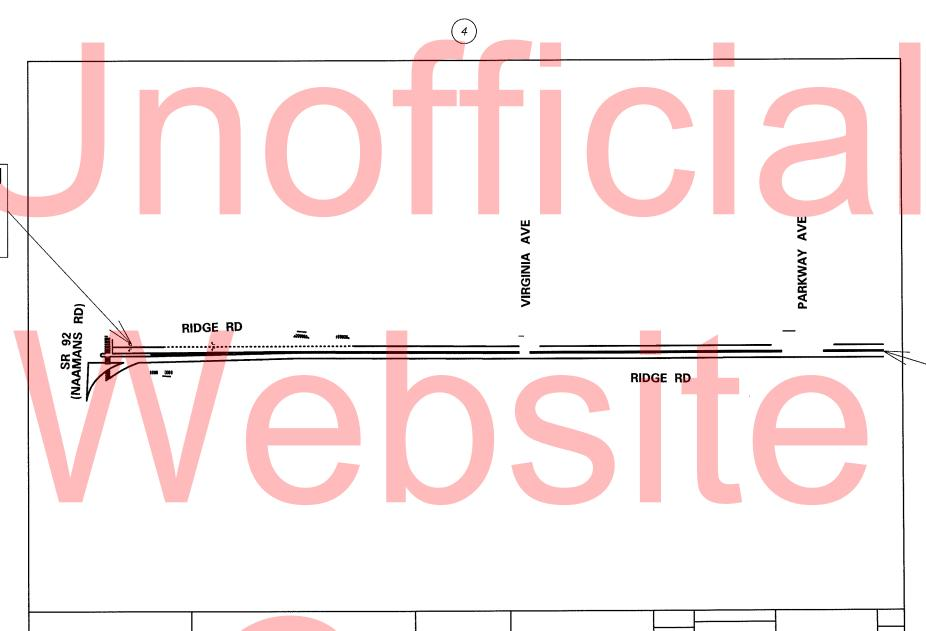
PROPOSED SIGNING AND STRIPING PLAN



PROPOSED SIGNING AND

1

LIMIT OF CONSTRUCTION CONTRACT T201506101 ROAD 17 (SR 92, NAAMANS ROAD)



LIMIT OF CONSTRUCTION CONTRACT T201506101 PENNSYLVANIA STATE LINE

DELAWARE DEPARTMENT OF TRANSPORTATION

ADDENDUMS / REVISIONS

SCALE
C 20 466

PAVEMENT & REHABILITATION NORTH-I, 2015 LOCATION 1, RIDGE ROAD PLAN SHEET INDEX

GENERAL NOTES FOR SIGNING AND PAVEMENT MARKINGS

- 1. ROADWAY GEOMETRY IS BASED ON AERIAL PHOTOGRAPHY AND FIELD VERIFICATION.
- ALL PAVEMENT MARKINGS SHOWN ARE PROPOSED. CONTRACTOR TO FOLLOW PROPOSED SIGNING AND PAVEMENT MARKINGS LEGEND. EXISTING PAVEMENT MARKINGS SHOWN ON AERIAL ARE NOT TO BE REPRODUCED UNLESS CALLED OUT AS SUCH, PER THIS PLAN.
- 3. REFERENCE CENTER LINE OR MEDIAN EDGE LINE FOR PAVEMENT MARKINGS LAYOUT.
- 4. THE CONTRACTOR SHALL BE GOVERNED BY THE STANDARDS AND REQUIREMENTS OF THE FOLLOWING PUBLICATIONS, EXCEPT WHEN MODIFIED BY SPECIAL PROVISIONS OF THIS CONTRACT OR THROUGH WRITTEN APPROVAL BY THE ENGINEER.

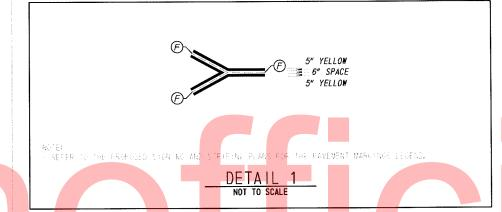
DELDOT - "MANUAL ON UNIFORM TRAFFIC CONTROL DEVICES", 2011 EDITION AND SUBSEQUENT REVISIONS (M.U.T.C.D.).

A.A.S.H.T.O. - "STANDARD SPECIFICATIONS FOR STR<mark>UCTURA</mark>L SUPPORTS FOR HIGHWA<mark>Y SIGN</mark>S, LUMINAIRES, AND TRAFFIC SIGNALS",
5TH EDITION WITH 2010 AND 2011 INTERIM REVISIONS.

F.H.W.A. - "STANDARD HIGHWAY SIGNS",

2004 EDITION, SUBSEQUENT REVI<mark>SIONS AND SUPPLEMENTS.</mark>

PAVEMENT MARKING DETAILS



Website 1981

DELAWARE DEPARTMENT OF TRANSPORTATION

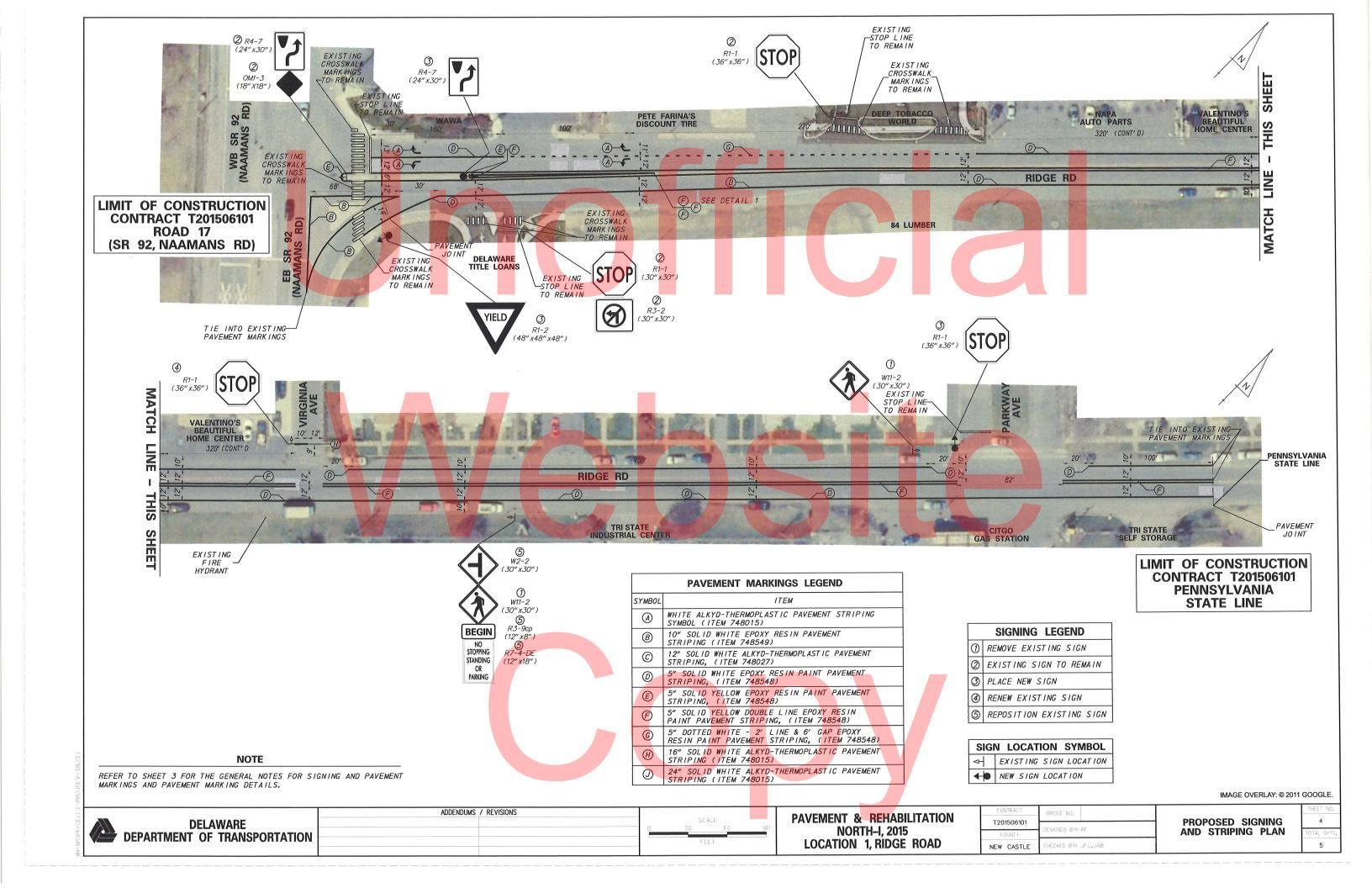
ADDENDUMS / REVISIONS

NOT TO SCALE

PAVEMENT & REHABILITATION NORTH-I, 2015 LOCATION 1, RIDGE ROAD CONTO CONT

NOTES AND DETAILS

3 1014, SHIS. 5



							4			ROAD	Ma 71						r	· · · · · · · · · · · · · · · · · · ·	
,	SHEET NO.		CODE	QTY.	DESCRIPTION ASSEMBLY NO	SIGN WIDTH	SIGN HEIGHT (IN)	SIGN AREA (SF)	ITEM 749687 SINGLE POST (EACH)			ITEM 749690 MULTI POST (POST NEEDED)		POST INSTALLATION	Code X11 12' Post	ITEM 749688 4" HOLE, 0-6"	ITEM 749689 4" HOLE, >6"	REMARKS	
						(IN)			DISPOSITION	REMOVE	INSTALL	SIGN DISPOSTION	REMOVE	INSTALL	TYPE	(W/ Basepost)	(EACH)	(EACH)	
1	4		R4-7(24)	1	KEEP RIGHT (Symbol) - 24x30	24"	30"		REMAIN							0	0	0	
55	4		OM1-3	1	TYPE 1 OBJECT MARKER	18"	18"		REMAIN							0	0	0	
1	4		R4-7(24)	1	KEEP RIGHT (Symbol) - 24x30	24"	30"	5	NEW		1				CONCRETE	1	1	0	
	4		R1-2(48)	1	YIELD	48"	48"	8	NEW		1				SOIL	1	0	0	
\perp	4		R1-1(30)	1	STOP	30"	30"		REMAIN							0	0	0	
) [4		R3-2(24)	1	LEFT TURN PROHIBITION (Sym <mark>bol)</mark> - 24x24	24"	24"		REMAIN							U	0	0	
1	4		R1-1(36)	1	STOP	36"	36"		REMAIN							0	0	n n	
+	4_		R1-1(36)	1	STOP	36"	36"	9	RENEW	1	1				SOIL	n n	0	0	
	4		V2-2_L(30)	1	SIDE ROAD (Perpendicular - Left) - 30x30	30"	30"		REPOSITION	1	1				SOIL	0	n n	0	
}	4		W11-2(30)	1	PEDESTRIAN (Symbol) - 30x30	30"	30"		REMOVE REPOSITION	1 1						0	n n	0	
+	4		R3-9cP (7-4-DE(12)	1	BEGIN (plaque) NO STOPPING, STANDING, OR PARKING - 12x18	30"	12" 18"		REPOSITION		1						n	0	
$^{+}$	4		R1-1(36)	1	STOP	12" 36"	36"	9	NEW	1		 			SOIL	1 1	0	0	
+	4		W11-2(30)	1	PEDESTRIAN (Symbol) - 30x30	30"	30"	J	REMOVE	1					0012	0	0	0	
+	- 4	-	VV 11-2(30)		PEDESTRIAN (SYMBON) - 30x30	30	30		TILIVIOVE	1						0	0	0	
+												 				0	0	0	
+								 //-	+							0	0	0	
+																0	0	0	
+																0	0	0	
+																0	0	0	
																0	0	0	
†																0	0	0	
T																0	0	Ü	
T																0	0	0	
Τ																0	0	0	
Ι																0	0	0	
																0	0	0	
L																0	0	0	
																0	0	0	
L							ļ									0 0	0	0	
1																U	0	0	
1									<u> </u>							U U	<u> </u>	0	
1									T						 	U U	0	0	
1									<u></u>							0	0	0	
+																n n	0	0	
+																0	0	1 - 1	
+		-					_									0	1 0	i o	
+		-						 								0	0	0	
+		\dashv														Ö	0	0	
		1_						1										0	



DELAWARE
DEPARTMENT OF TRANSPORTATION

ADDENDUMS / REVISIONS

PAVEMENT & REHABILITATION NORTH-I, 2015 LOCATION 1, RIDGE ROAD

CONTRACT	BRIGH NO.						
T201506101	DESIGNATURE AF						
COUNT	- DESIGNATO 611 PV						
NEW CASTLE	CHLCAEC BY: JELLIAS						

SIGN SCHEDULE

5 :01A_ \$8:75,